

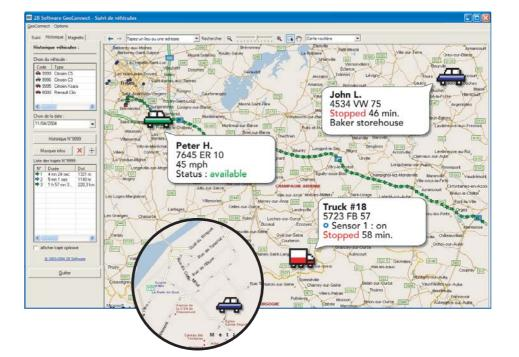
Based on GPS positioning and GPRS wireless communication, our solution allows you to manage your mobile assets in real-time from any computer connected to the Internet.

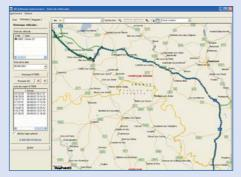
Our solution ensures you a fast return on investment, giving you all the information you need to improve your business productivity.

GeoConnect software system organizes data into customizable reports and graphs to enable you to identify cost saving or income generating opportunities.



Mobile assets tracking and fleet management





Track your vehicles in real-time and display trip history

Report publics (activity) Velocate: Citota Cit (2010) along control 2 at	1010			ada			844.000	100
And other Designment and the second s	221 - Barry							
A retroute devert se trouter dans la come TOE		41.36 million at 76.7						
A francis provide data								
Conversion of the local sector of the local se	Conductorer	Carls	Talked	- 140	Belle	Texteres .	Varana	Localization
Lange and a close second activity	Altta	\$494-1H	\$5.2534	10.000	Fires 34 are:	8.5498	May Might Date 127 and	•
Train de	3,111.8	Date - fail	10.000	10021301	212011000	34.00	Anno Phinton	
Disessential in chain inscent partons							-	
iente Norte na des ser Carta 1811 IV Aules Il Nationapos Antonios		Littleter	102101	14.22.59	S4 per 58 sec			30
Statement in other terrinet patrons	A117.8	Deni-fa	48.22.26	12-18.28	154/million	-	Rei, 11 and Rei, 14 and	•
ALTER Production de Colonie de Colonie Militérie de Colonie de Colonie		Littlehuffer	10 16 28	1238-04	19-01 800 21 800			1.50
eren Peulle an december 1910: José, Pandre Carell		Louisetter	1210.00	1400.00	25.00 ees 10 ees			-
non Regia de Osmidae DE Gruez, Nancia-Canili		ione.	1400.00	1926.41	25.36 mm #1 sec			1 E
	4202	TRA-CO.	HINK	164148	7946334	1000	22 222	

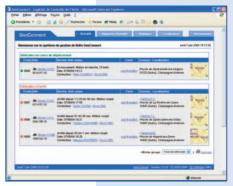
Display detailed activity reports

- ► Control your fleet activity in the field
- Maximise your vehicules utilization
- ► Increase your mobile staff efficiency
- Eliminate paper time sheets and time sheet fraud
- Improve driver and content security
- Improve asset loss recovery and prevention
- Document actual routes driven and stops made
- Improve customer service

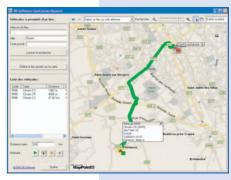
Main Features

- Instant vision of your fleet status : vehicles locations and status, drivers name, speeds, etc.
- Real time tracking of one or more vehicles on a map. Display all trips for a given date.
- Fully customizable daily activity reports, global reports and statistical reports. Side-by-side comparison of serveral vehicles.
- Create zones, corridors and geo-fences.
- Exchange text messages with drivers and send directions. On-board navigation.
- Jobs planning and transimission to mobile employees. View of each job status in real-time.
- GeoConnect is designed for a wide range of assets :
- Cars
- Small trucks, motor trucks
- Motor coaches, buses
- Construction machines and vehicles
- Trailers, tractor-trailers
- Containers, cargo
- Boats, ships
- Isolated workers,
- Etc.

- Be instantly alerted in case of abnormal behavior.
- Locate quickly the nearest available worker.
- View Tachograph real-time status, and daily, weekly or monthly reports.
- Export reports and data in PDF, Word, Excel and GIS format. Import your own data in the system.
- Receive email reports automatically, daily, weekly or monthly.
- Integration with third party software applications.



Check your vehicles status at a glance



Find closest vehicles to a location

Industry sector :

- Freight, distribution and logistics
- Courrier and express services
- Passenger transportation
- Building services
- Local goverment
- Car rental
- Emergency services
- Distance monitoring and patrol
- Customs, transit tracking
- Etc.



Detailed worldwide fast mapping

Contact us :

2B Software 7 rue de la Marne 57000 METZ FRANCE

Phone : +33 (0)3.87.37.36.18 Mobile : +33 (0)6.67.31.30.15 Email : contact@2bsoftware.fr

http://www.geoconnect.fr



